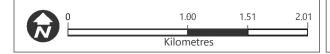


Maloneys Beach to South Durras walking track

Overview map







This map does not provide detailed information on topography, alerts or opening times and may not be suitable for some activities.

Map Published: 21-Aug-2023



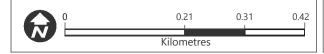




Maloneys Beach to South Durras walking track

Detail: North Head area







This map does not provide detailed information on topography, alerts or opening times and may not be suitable for some activities.

Map Published: 21-Aug-2023



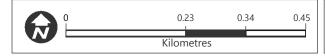




Maloneys Beach to South Durras walking track

Detail: Wasp Head area







This map does not provide detailed information on topography, alerts or opening times and may not be suitable for some activities.

Map Published: 21-Aug-2023







